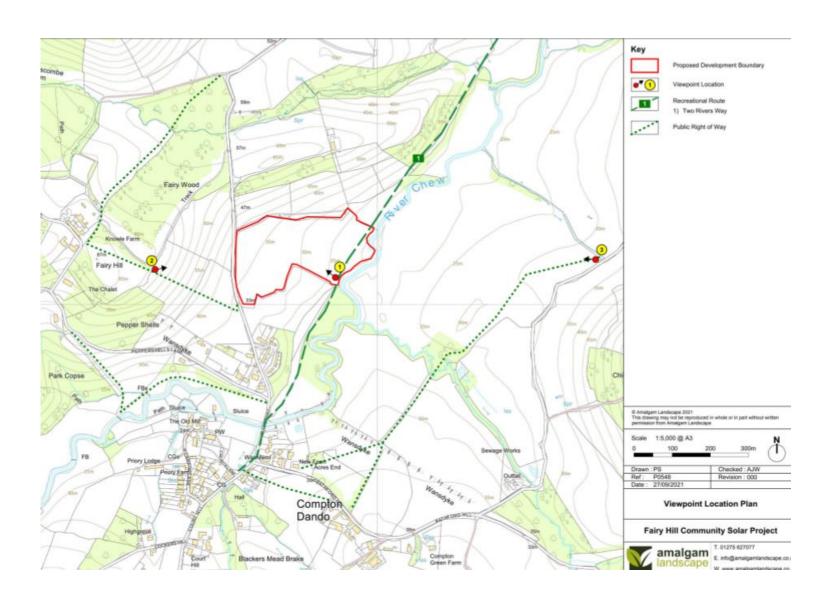
Original
Consultation
design
viewpoints



Original Public Consultation Viewpoint 1

View from bottom of field along Chew river walk







Original Consultation Viewpoint 2

View from top of Telegraph Hill







Original Consultation Viewpoint 3

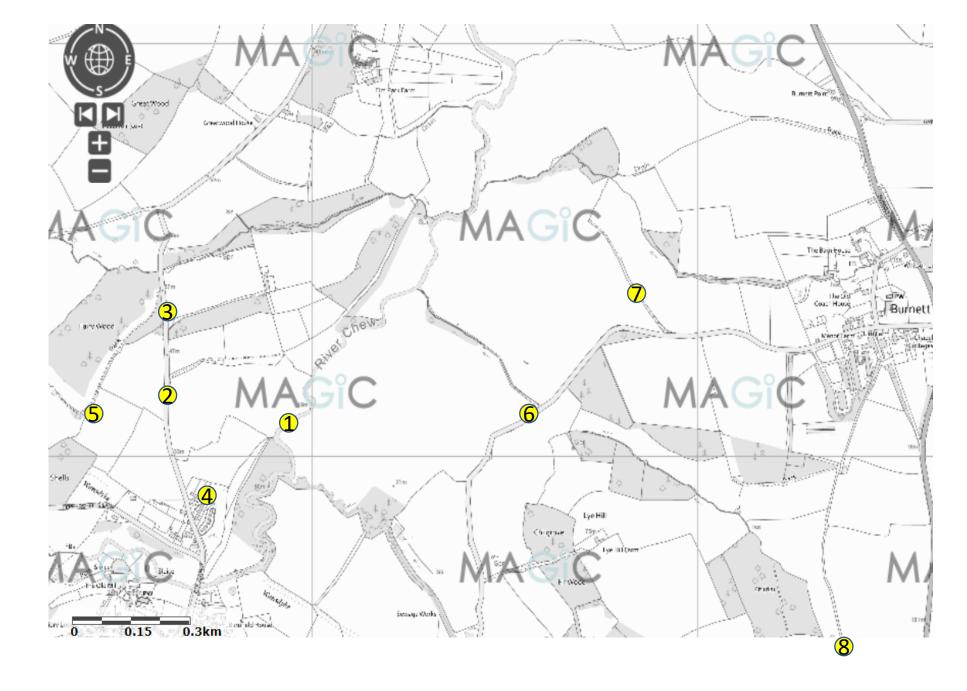
View from half way up the road from Compton Dando to Burnett







Updated
Alternative
Design
Viewpoints



Viewpoint 1 – alternative design

- Difference versus original design:
 - Array moved further down the field
 - Additional trees planted between hedge and road

View from bottom of field along Chew river walk



New viewpoint 2, alternative design

- Difference versus original design:
 - Array moved further down the field
 - Additional trees planted between hedge and road.
 - Access track moved to skirt perimeter of fence

View from current gate to field, along Chewton Road (Fairy Hill)







Viewpoint 3, alternative design

- Difference versus original design:
 - Array moved further down the field
 - Additional trees planted between hedge and road (not yet added to visual in this case)

View from top of hill on Chewton Road as entering village



New Viewpoint 4, alternative design

- Difference versus original design:
 - Array moved further down the field
 - Hedgerow will have dying elms replaced and additional planting to block any gaps in hedgerow

View from upstairs window of 4 Fairy Hill



gure 9A ewpoint 4 - From first floor, rear bedroom of 4 Fairy Hill, Compton Dando

OG grid reference: E 36471 in 194655 Horizontal field of Hele: S0' (splindball projection) Cameria: Nikos OE10 Clair. OE000002 Proposed Community Selan Array
Fairy Hill



Figure 9B Viewpoint 4 - From first floor, rear bedroom of 4 Fairy Hill, Compton Dand

OS gris nútreros: 8 36/11 to 16600 Holizensk flató of rése: 90° (spéndelad projectors) Cemeio: 18kion 0610 Date: 07010000 Preposed Germanichij Salar Arasy Palan 588

Viewpoint 5, alternative design

- Difference versus original design:
 - Array moved further down the field, reducing angle of view
 - Additional trees planted between hedge and road
 - This view was viewpoint2 in the consultation

View from top of Telegraph Hill











Viewpoint 6 alternative design,

- Difference versus original design:
 - Array moved further down the field, reducing angle of view
 - Additional trees planted between hedge and road
 - This view was viewpoint3 in the consultation

View from half way up the road from Compton Dando to Burnett







New Viewpoint 7 Alternative Design

- Difference versus original design:
 - Array moved further down the field
 - Additional trees planted between hedge and road

View from top of hill on the road to Burnett








New Viewpoint 8 Alternative Design

- Difference versus original design:
 - Array moved further down the field
 - Additional trees planted between hedge and road

View from the North-South footpath to Burnett East of Lye Hill





Comparisons

Comparing Original 1 vs New 1













Comparing Original2 versus new 5













Comparison of Viewpoint 3 versus viewpoint 6











